



Illustration Key




Auxiliary Spillway to Harewood Creek - Anchored Channel Option 1 View from across the lake





Auxiliary Spillway to Harewood Creek - Anchored Channel Option 1 View from the lake






Auxiliary Spillway to Harewood Creek - Anchored Channel Option 1 View approximately from floating dock





Auxiliary Spillway to Harewood Creek - Anchored Channel Option 1 Aerial view from the north





Auxiliary Spillway to Harewood Creek - Anchored Channel Option 1 Aerial view from the south





Auxiliary Spillway to Harewood Creek - Labyrinth /Box Culvert Open Channel Option 2 Aerial view from the north






Auxiliary Spillway to Harewood Creek - Labyrinth /Box Culvert Open Channel Option 2 Aerial view from the south





Auxiliary Spillway to Harewood Creek - Labyrinth / Box Culvert Cut and Cover Option 3 Aerial view from the north





Auxiliary Spillway to Harewood Creek - Labyrinth / Box Culvert Cut and Cover Option 3 Aerial view from the south

