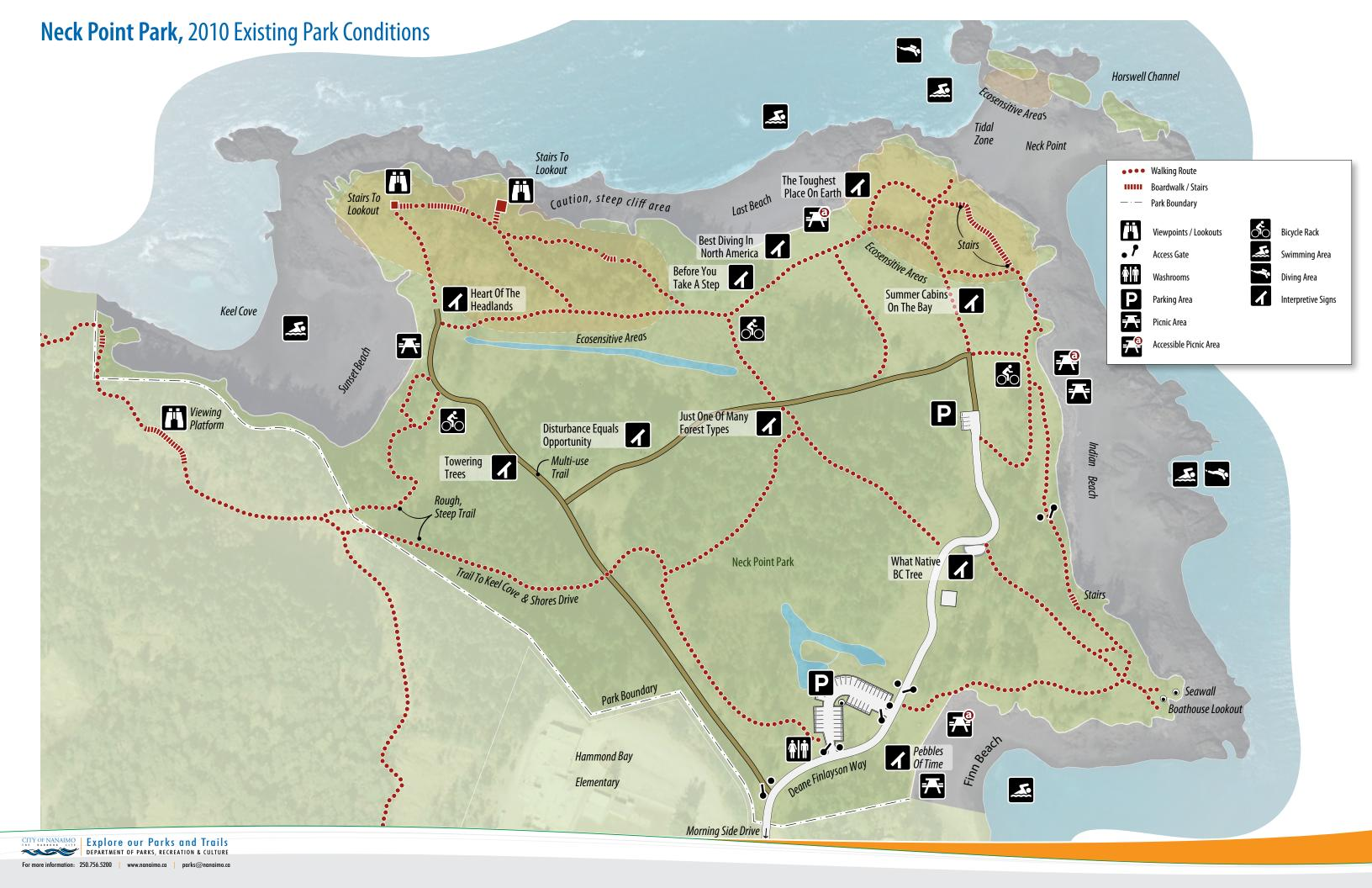
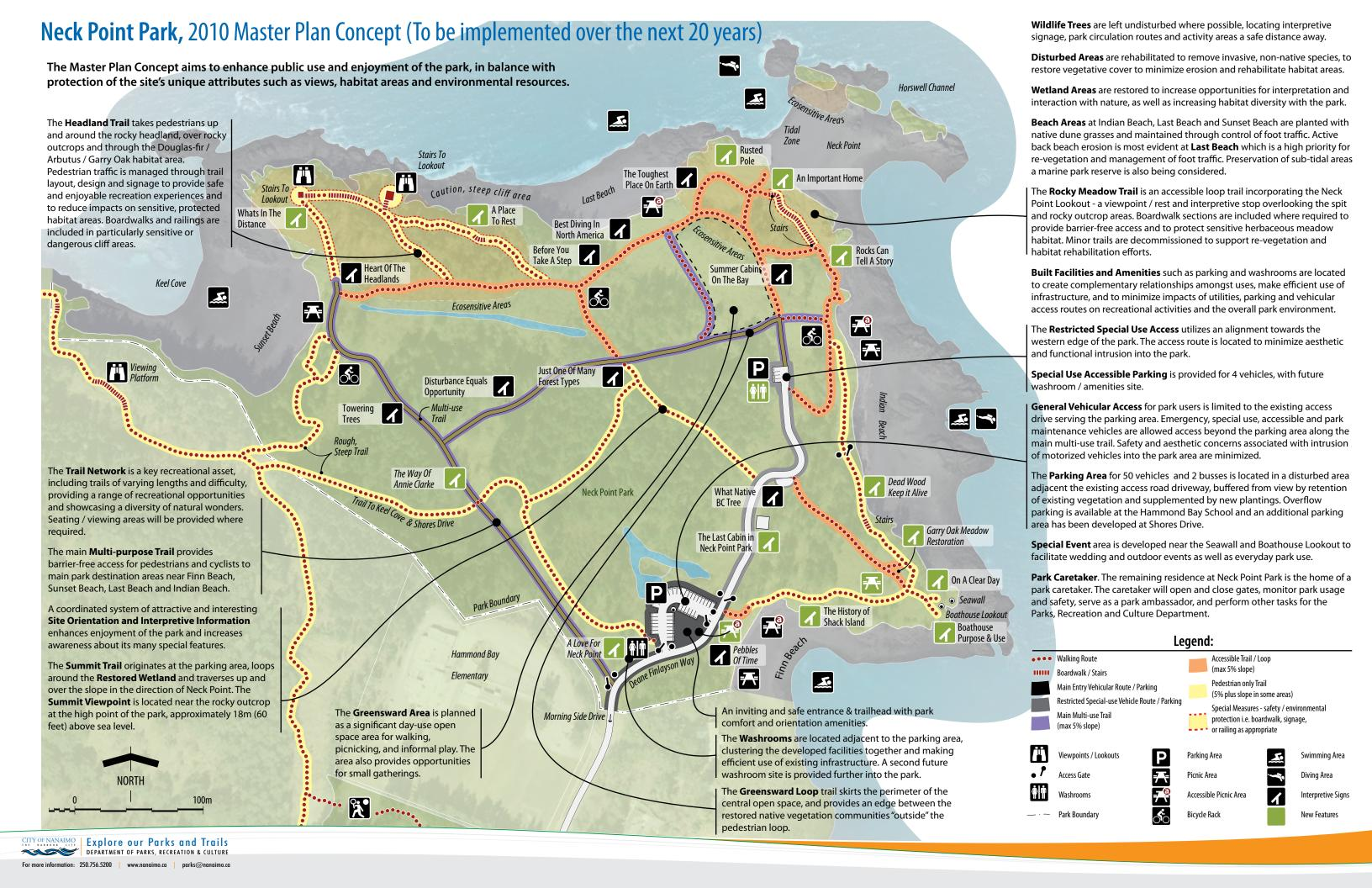
# Neck Point Park, Neighbourhood Context Map



# **Neck Point Park,** Summary of Natural Features





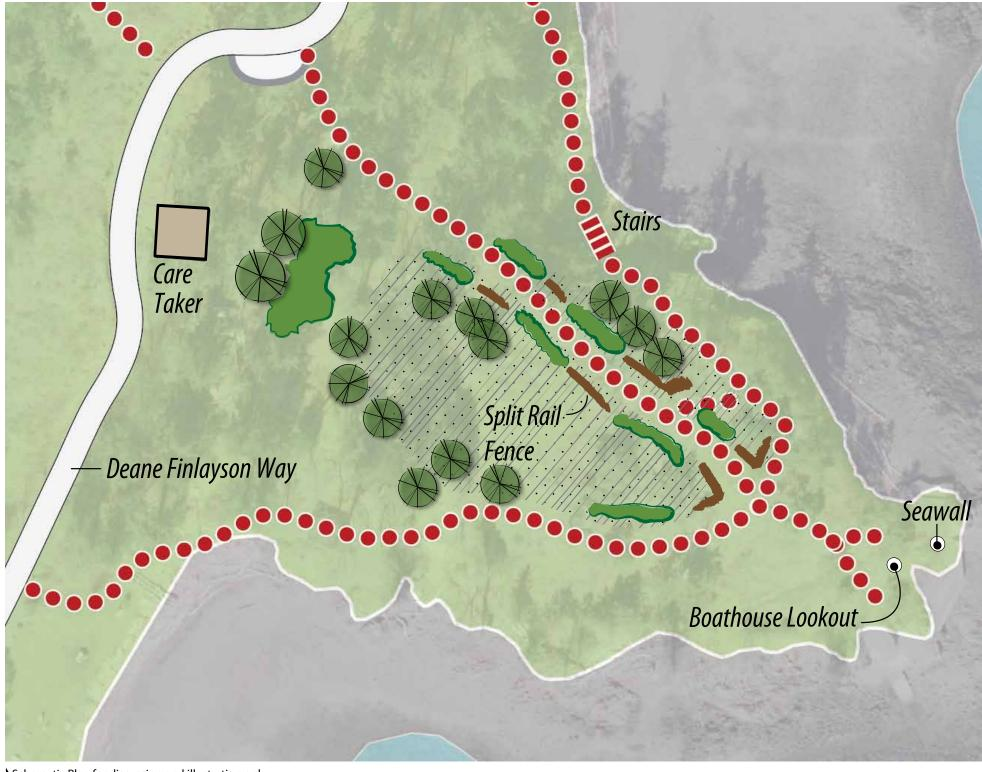


## **Neck Point Park**, Park Improvement Concept for 2009 Acquisition Area (to be implemented in 2010 - 2011)



## **Schematic Meadow Restoration Planting Plan**

The planting plan below uses plants from the original (NPPVMP) plant list to rehabilitate the site as a Garry Oak Meadow. Restoration planting of this area will begin in the fall of 2010.



Schematic Plan for discussion and illustration only.

# Explore our Parks and Trails DEPARTMENT OF PARKS, RECREATION & CULTURE For more information: 250.756.5200 | www.nanaimo.ca | parks@nanaimo.ca

#### Planting List: Meadow Restoration

#### Trees



	Common Name	Latin Name	Size	Notes		
	Garry Oak	Quercus garryana	Large planting stock	• 2-3 m o.c.		
				<ul> <li>Some pruning and removal of Douglas-firs may be required to promote Oak and Arbutus growth.</li> </ul>		
				<ul> <li>Controlled burns may be tested as a means to restore Garry Oak meadows and habitat.</li> </ul>		
	Arbutus	Arbutus menziesii	Large planting stock	Some pruning and removal of Douglas-firs may be required to promote Oak and Arbutus growth.		

#### Shrubs

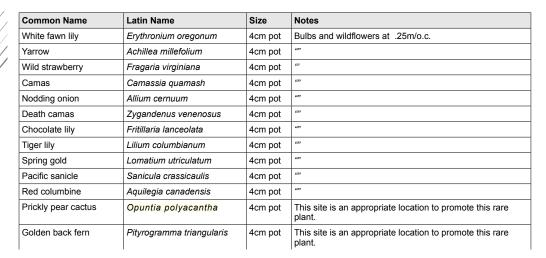


Common Name	Latin Name	Size	Notes
Ocean spray	Holodiscus discolor	#2 pot	At 1.5 m spacing o.c.
Tall Oregon grape	Mahonia aquifolium	#2 pot	us
Red flowering current	Ribes sanguineum	#2 pot	437
Baldhip rose	Rosa gymnocarpa	# 2 pot	Can be planted along the trail as a barrier planting where there is no fence.

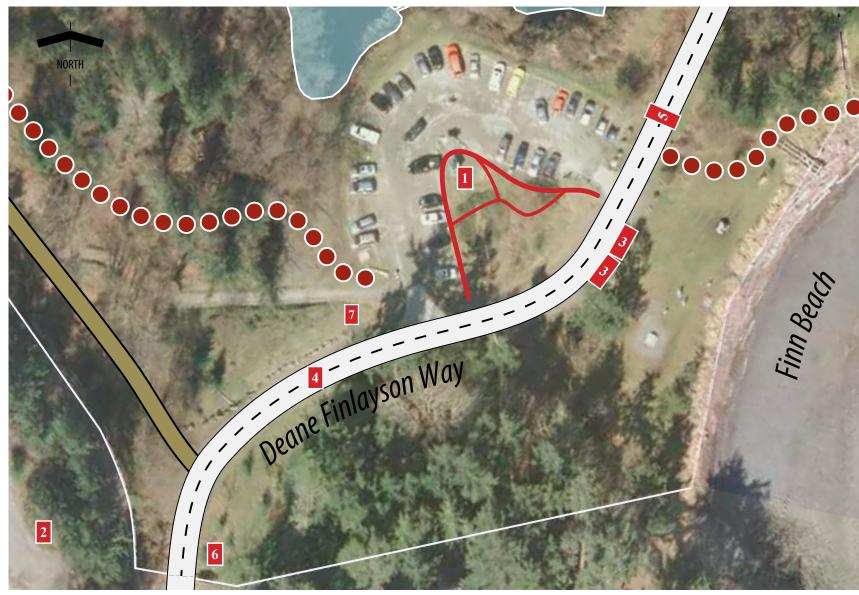
#### Seed mixes

Common Name	Latin Name	Size	Notes
Garry Oak upland mix	NA	Seed mix	<ul> <li>Soil will be opened up prior to seeding to bring up native seed banks in conjunction with new seed.</li> <li>Grass will provide erosion control cover and allow colonization by other native plants and natural succession.</li> </ul>

#### Herbaceous plants and Wildflowers



## Neck Point Park, Park entrance and trailhead improvments (to be implemented in Fall 2010 & Spring 2011)



## 1 CENTRAL TRAILHEAD

Develop a central trailhead in the parking lot area. This will include:

- informational signage about safety, accessibility & safe pedestrian routes,
- as well as an area for posting community news,
- adding a picnic table,
- screening the current washroom, and
- relocating dog station, garbage and other park amenities to a central location,
- vegetation thinning and trimming to create and maintain good sightlines.
- "declutter" parking lot signage and strategically locate information and Park regulation information.

#### 2 PARKIN

Develop an agreement with Hammond Bay School to utilize their parking lot for the park at peak times.

### 3 Bus Parking

Parking for 2 busses in the parking area.

## 4 DEANE FINLAYSON WAY

- Naming of the park access road after Deane Finlayson,
- Widen to allow for safe passage of 2 vehicles entering the park.

## 5 GATE

Move one gate adjacent to the parking area

#### 6 IMPROVE PARK ENTRANCE SIGN

#### 7 Washrooms

Relocate existing washroom structure. New site is accessible from trailhead and trail with good sitelines for security, but offers more privacy to users.







