

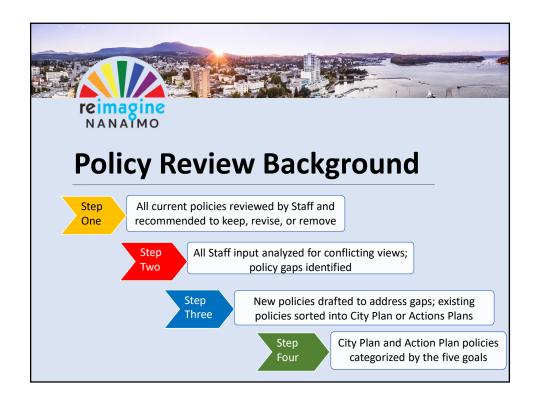




Today's Agenda

- 1. Phase 2 Update
 Engagement Summary and Policy Review Underway
- 2. Action Plan Overview
 Strategies and Concepts in Development
- 3. Next Steps and Timeline Key dates and activities









Phase 2 = 2,220 Participants!

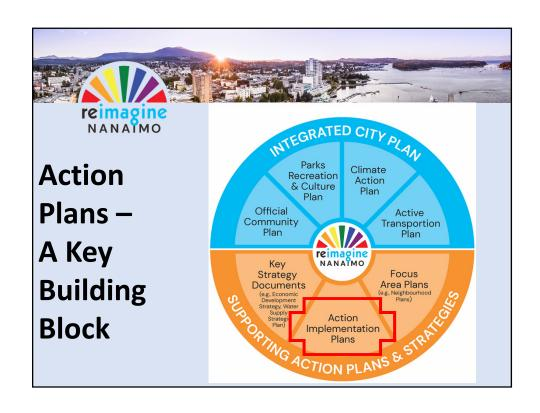
Foundations

- Online Foundations Feedback Form = 476 participants
- Foundations Self-Guided Workshop = 4 participants

Scenarios

- Online Scenarios Survey = 1537 participants
- Scenarios Self-Guided Workbook = 7 participants
- General Public Scenarios Workshops = 94 participants
- Representative Group Workshops = 20 participants
- Other workshops (VIU, Development Community, etc.) = 82 participants









Topic: Thriving Waterfront



Goal: An Empowered Nanaimo

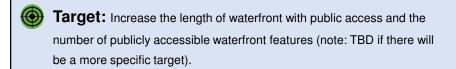


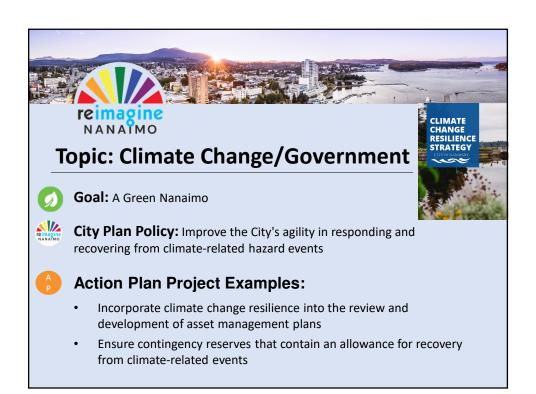
City Plan Policy: Create and maintain public access to Nanaimo's waterfront, and encourage its use (Existing OCP policy #4.2.17)

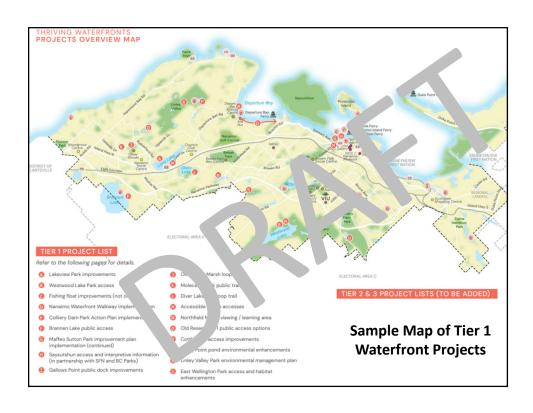


Action Plan Project Examples:

- Continue to work with BC Parks and Snuneymuxw First Nation to provide physical access and interpretive information to Saysutshun via Sway-a-Lana/Maffeo Sutton Park and the waterfront walkway.
- Secure a legal trail right-of-way to Joan Point Park.













- Engagement Input Analysis and Summary
 – ongoing and expected late October
- Draft Policy Review, Gap Analysis, New Draft Policy Development (Committee Workshops and Staff review)
- Recommended Land Use Scenario Confirmation
- Drafting of Integrated City Plan and Action/Implementation Plans

