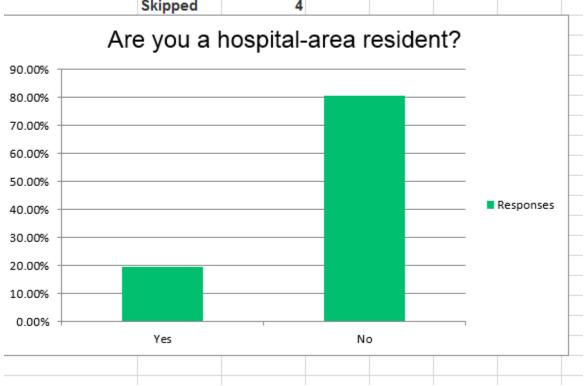


HOSPITAL AREA PLAN – ISSUES AND OPPORTUNITIES ONLINE SURVEY – CONSOLIDATED COMMENTS SURVEY PERIOD: June 22nd to August 25th, 2017

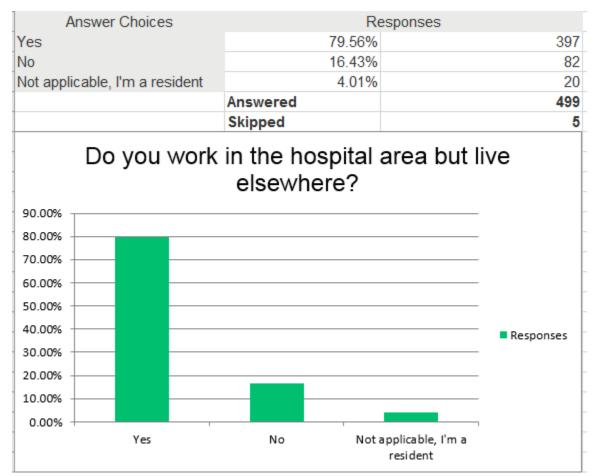
TOTAL RESPONSES: 505 (NOTE: Not all respondents answered all questions)

Q 1. Are you a hospital-area resident?

Answer Choices	Respo	nses			
Yes	19.40%	97			
No	80.60%	403			
	Answered	500			
	Skipped	4			



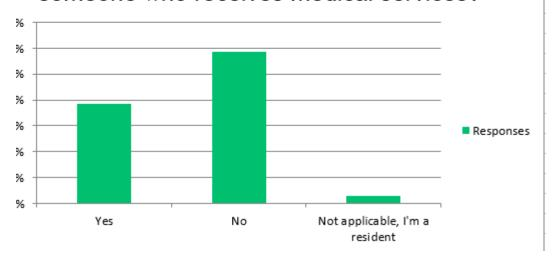
Do you work in the hospital area but live elsewhere? Q 2.



Q 3. Do you travel to the hospital area to receive medical services, or to visit someone who receives medical services?

Answer Choices		Responses	
	38.52%		188
	58.61%		286
oplicable, I'm a resident	2.87%		14
	Answered		488
	Skipped		16

Do you travel to the hospital area to receive medical services, or to visit someone who receives medical services?



Q 4. What are three things you like most about the hospital area?

Answered 336 Skipped 168

RESULTS				
TOPIC	Number of mentions			
Central	140			
Greenspace	71			
Access	64			
Trees	52			
Amenities	50			
Quiet	47			
Hospital	46			
Parking	39			
Walkable	27			
Shopping	26			
Medical	24			
Residential	14			
Bus	12			
Neighbourhood	10			
Safe	10			
Buildings	9			
Mix	9			
Bikeable	8			
Growth	8			
View	5			
Affordable	4			
People	4			
Clean	3			
Flat	3			
Family	2			
Snowplow	2			
Friendly	1			
Lighting	1			
Off leash	1			
Pickleball	1			
Sunny	1			
Housing	1			

Q 5. What are three things that you would like to improve in the hospital area?

Answered 500 Skipped 5

RESULTS				
TOPIC	Number of Mentions			
parking	292			
greenspace	60			
traffic	57			
restaurants	39			
safety	38			
intersection	26			
crosswalks	23			
access	22			
speeding	21			
litter	19			
bikeability	18			
sidewalks	18			
transit	16			
smoking	16			
walkability	16			
visibility	13			
congestion	12			
lighting	12			
services	9			
stores	9			
benches	7			
business	6			
crime	6			
healthcare	6			
enforcement	5			
neighbourhood	5			
accommodation	4			
homelessness	4			
affordability	3			
roads	3			

development	2
noise	2
cleanliness	1
ditches	1
graffiti	1
landscaping	1
overbuilding	1
poverty	1
washrooms	1

Q 6. How would you describe the character of the hospital area?

Answered 336 Skipped 168

RESULTS				
TOPIC	Number of Mentions			
Older	72			
Run Down	71			
Residential	37			
Mixed	30			
Unsafe	30			
Hectic	27			
Congested	25			
Good	20			
Growing	18			
Plain	17			
Charming	16			
Quiet	16			
Friendly	14			
Traffic	12			
Commercial	10			
Dense	10			
Family	10			
Healthcare	10			
Community	9			
Development	9			
Parking Issues	9			
Working-class	9			
Low income	6			
Apartments	5			
Crime	4			
Noisy	4			
Retro	4			
Secure	4			
Confusing	3			
Dirty	3			

Inaccessible	3	
Industrial	3	
Lack of Greenspaces	3	
Rentals	3	
Unfriendly	3	
Affordable	2	
Bike lane problem	2	
Organized	2	
Schools	2	
Seniors	2	
Services	2	
Characters	1	
Conservative	1	
Crowded	1	
Deteriorating	1	
Greenspace	1	
Metropolitan	1	
Poor transit	1	
Poverty	1	
Retail	1	
Unplanned	1	
Walkable	1	

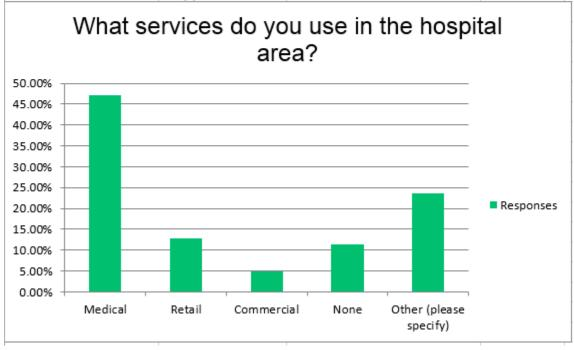
Q 7. As the neighbourhood grows, how would you like to see the character of the hospital area change, if at all?

Answered 311 Skipped 193

RESULTS				
TOPIC	Number of mentions			
Central	140			
Greenspace	71			
Access	64			
Trees	52			
Amenities	50			
Quiet	47			
Hospital	46			
Parking	39			
Walkable	27			
Shopping	26			
Medical	24			
Residential	14			
Bus	12			
Neighbourhood	10			
Safe	10			
Buildings	9			
Mix	9			
Bikeable	8			
Growth	8			
View	5			
Affordable	4			
People	4			
Clean	3			
Flat	3			
Family	2			
Snowplow	2			
Friendly	1			
Lighting	1			
Offleash	1			
Pickleball	1			
Sunny	1			
Housing	1			

Q 8. What services do you use in the hospital area?

Answer Choices	Responses		
Medical	47.21%	186	
Retail	12.94%	51	
Commercial	4.82%	19	
None	11.42%	45	
Other (please specify)	23.60%	93	
	Answered	394	
	Skipped	110	



RESULTS			
TOPIC Number of Mentio			
None	43		
Medical	26		
Retail	23		
All of above	19		
Commercial	1		

Q 9. What additional services are needed in the hospital area?

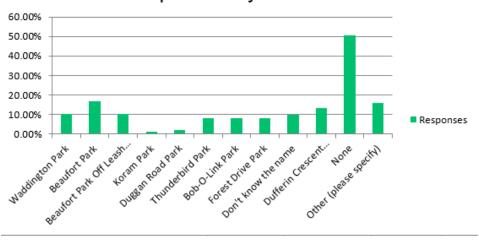
Answered 242 Skipped 262

RESULTS				
TOPIC	Number of mentions			
Restaurants	101			
Parking	52			
Hospital improvements	27			
Retail	16			
Healthcare services	15			
Greenspace	12			
Daycare	10			
More frequent transit	10			
Patient/family/worker				
accommodation	10			
Health food grocery store	8			
Sidewalks	7			
Wellness/Recreation	6			
Banks	5			
Bylaw enforcement	4			
Speed control	3			
Playgrounds	3			
Schools	2			
Family areas	2			
Walkability	2			
Garbage cans	2			
Community police station	1			
Density housing	1			
Better signage	1			
Library	1			
Gas station	1			
Post Office	1			
Fully fenced offleash park	1			
Bikeability	1			
Public washroom	1			
Lecture theatre	1			
Intersection improvements				
(Northfield & Boundary)	1			

Q 10. Which hospital-area parks or open spaces do you use?

Answer Choices	Resp	onses	
Waddington Park	10.22%	37	
Beaufort Park	16.57%	60	
Beaufort Park Off Leash Dog Area	10.22%	37	
Koram Park	1.38%	5	
Duggan Road Park	1.93%	7	
Thunderbird Park	8.29%	30	
Bob-O-Link Park	8.29%	30	
Forest Drive Park	8.29%	30	
Don't know the name	9.94%	36	
Dufferin Crescent Elementary School	13.26%	48	
None	50.55%	183	
Other (please specify)	15.75%	57	
	Answered	362	
	Skipped	142	

Which hospital-area parks or open spaces do you use?



RESULTS	
TOPIC	Number of Mentions
Woodlands	8
Not applicable	8
Hospital Grounds	6
None	6
Don't know locations of parks	5
1680 Dufferin Greenspace	5
Grant Avenue	4
Chinese Cemetery Trail	3
Dufferin Crescent	2
Bowen Park	2
Grant Avenue Health green	
space	2
Quarterway School	1
Mansfield Park	1
St. Andrews	1
Nightingale Crescent	1
Dufferin Elementary	1
Sunderland Street	1
Crescent Road Path to Bowen	1
Trails behind Pharmasave	1
Millstone River	1
Davie Lane Park	1
Latimer Park	1
Tennis Courts	1
Nelson Street	1
E&N Trail	1
Beban Park	1
1125 Dufferin Greenspace	1

Q 11. What could be done to improve hospital-area parks?

Answered 216 Skipped 288

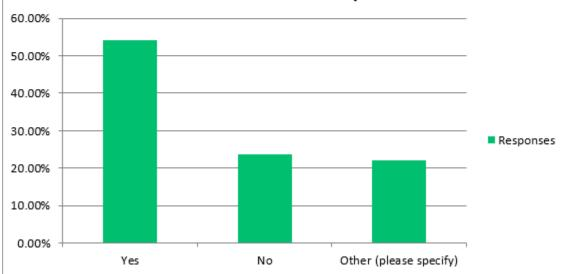
RESULTS		
TOPIC	Number of mentions	
Benches	26	
Playgrounds	23	
Clean up	20	
Walking Paths/Trails	19	
Signage	18	
Make safer	18	
Picnic tables	17	
Garbage cans	16	
Maintenance	15	
More parking	15	
Better equipment	12	
More trees	12	
Lighting	11	
More greenspace	11	
More dog off leash areas	8	
Police/Security presence	7	
Wheelchair accessible	7	
Modernize	7	
Use empty space		
(Woodlands etc.)	6	
Shade	6	
Dog poop clean up	4	
Waterpark	4	
Bike Paths	3	
Fewer street people	3	
Covered areas	3	
Needle pick up	3	
Improved visibility	3	
Drug and alcohol free	2	
Artwork	2	
Fountains	2	

Sports events	1
Reduce noise	1
Basketball courts	1
No dogs allowed	1
Barbecue pits	1
Festivals	1
Remove bike lanes	1
Make parks larger	1
Community garden	1

Q 12. Does the local road network meet your needs for vehicle transportation?

Answered	389		
Skipped	115		
Answer Choices	F	Responses	
Yes	54.24%	211	
No	23.65%	92	
Other (please specify)	22.11%	86	
	Answered	389	
	Skipped	115	

Does the local road network meet your needs for vehicle transportation?



RESULTS		
TOPIC	Number of mentions	
Northfield/Boundary intersection		
dangerous	28	
Poor visibility caused by parked		
cars makes road access unsafe	15	
Traffic too busy and congested	14	
Yes	10	
Bike lanes are confusing and		
dangerous	8	
Traffic control needs improvement	5	
Difficult highway access	5	
Need more bike lanes	5	
Worried high density will cause		
congestion problems in future	4	
No	4	
ОК	3	
Need more/safer crosswalks	3	
Roads are in need of repair	3	
Poor transit service	2	
Don't drive	2	
Not applicable	2	
Need more parking	2	
Shopping centre exit unsafe	2	
Need more sidewalks	1	
Need wheelchair accessible		
sidewalks	1	
Need better out-of-town transit	1	
Good access from Parkway	1	
Waddington/Terminal Road		
intersection dangerous	1	
Dufferin/Waddington intersection	1	

Q 13. What could be done to improve the vehicle transportation network in the hospital area?

Answered 294 Skipped 210

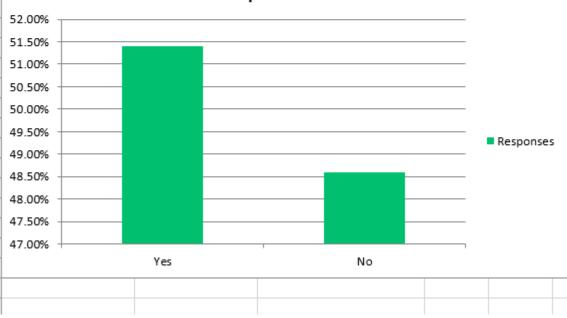
RESULTS		
TOPIC	Number of mentions	
Island Highway-Northfield-Boundary		
intersection	67	
Hospital parkade	31	
Transit improvements	30	
More parking	25	
Road network	17	
Crosswalks	16	
Island Highway-Waddington intersection	14	
Cycling lanes	12	
Intersection improvements	10	
Sidewalks	9	
Don't know	9	
Boundary-Dufferin intersection	9	
Cycling network	8	
Free parking	7	
Nothing required	6	
Traffic signs	5	
Pedestrian safety	5	
Park-and-ride	5	
On-street parking	5	
Bowen-Dufferin intersection	5	
Traffic calming	4	
Restrict parking	4	
Residents' only parking	4	
Reduce speed limits	4	
Reduce Dufferin speed limits	4	
Free hospital parking	4	
Express bus	4	
Dufferin volume	4	
Bylaw enforcement	4	
Boundary cycling lane dangerous	4	

Transit integration Traffic enforcement Road maintenance Relocate hospital Reduce on-street parking Okay Aboptital entrance bus stop Dufferin Safety Crescent View Congestion Westhill-Dufferin intersection Upset residents Transit shelters Traffic circle Townsite Street lighting Strathmore Stephenson Point Restrict on-street parking Remove cycling lanes Pedestrian intersections 1 Restrict and several entrance bus stop Differ roads 1 Tourning lights 1 Transit shelters 1 Traffic circle 1 Townsite 1 Street lighting 1 Street lighting 1 Street lighting 1 Street parking at curves 1 Restrict on-street parking Remove cycling lanes Pedestrian intersections 1 Pedestrian intersections 1 Parkway access 1 New residential developments 1 Manage on-street parking 1 Light rail train 1 Improve cycling network 1 Hospital turning lanes 1 Hospital taxi stand 1 Hospital signage 1 Hospital faxi stand 1 Hospital frain 1 Divert traffic 1 Divert traffic 1 Departure Bay Cycling safety 1	Turning lanes	3
Traffic enforcement Road maintenance Relocate hospital Reduce on-street parking Okay Dufferin Safety Crescent View Congestion Wider roads Westhill-Dufferin intersection Upset residents Traffic circle Townsite Street lighting Strethmore Stephenson Point Restrict on-street parking Remove cycling lanes Pedestrian intersections Dayset residental developments New residential developments New residential developments Manage on-street parking Hospital taxi stand Hospital signage Hospital drop-off parking Hammond Bay Enforce speed limits Dufferin-Waddington intersection 1 2 2 2 2 3 4 4 5 6 7 7 8 8		
Relocate hospital 2 Reduce on-street parking 2 Okay 2 Hospital entrance bus stop 2 Dufferin Safety 2 Crescent View 2 Congestion 2 Wider roads 1 Westhill-Dufferin intersection 1 Upset residents 1 Turning lights 1 Transit shelters 1 Traffic circle 1 Townsite volume 1 Townsite volume 1 Street lighting 1 Strathmore 1 Stephenson Point 1 Restrict parking at curves 1 Restrict on-street parking 1 Remove cycling lanes 1 Pedestrian intersections 1 Parkway access 1 New residential developments 1 Manage on-street parking 1 Hospital turning lanes 1 Hospital turning lanes 1 Hospital turning lanes 1 Hospital turning lanes 1 Hospital signage 1 Hospital drop-off parking 1 Light rowled the first parking 1 Light conditions 2		
Relocate hospital 2 Reduce on-street parking 2 Okay 2 Hospital entrance bus stop 2 Dufferin Safety 2 Crescent View 2 Congestion 2 Wider roads 1 Westhill-Dufferin intersection 1 Upset residents 1 Turning lights 1 Transit shelters 1 Traffic circle 1 Townsite volume 1 Townsite volume 1 Street lighting 1 Strathmore 1 Stephenson Point 1 Restrict parking at curves 1 Restrict on-street parking 1 Remove cycling lanes 1 Pedestrian intersections 1 Parkway access 1 New residential developments 1 Manage on-street parking 1 Hospital turning lanes 1 Hospital turning lanes 1 Hospital turning lanes 1 Hospital turning lanes 1 Hospital signage 1 Hospital drop-off parking 1 Light rowled the first parking 1 Light conditions 2	Road maintenance	2
Reduce on-street parking 2 Okay 2 Hospital entrance bus stop 2 Dufferin Safety 2 Crescent View 2 Congestion 2 Wider roads 1 Westhill-Dufferin intersection 1 Upset residents 1 Turning lights 1 Transit shelters 1 Traffic circle 1 Townsite volume 1 Townsite 1 Street lighting 1 Strathmore 1 Stephenson Point 1 Restrict parking at curves 1 Restrict on-street parking 1 Remove cycling lanes 1 Pedestrian intersections 1 Parkway access 1 New residential developments 1 Improve cycling network 1 Hospital turning lanes 1 Hospital drop-off parking 1 Light row addington intersection 1 Divert traffic 1 Departure Bay 1 Cycling safety 1		
Okay2Hospital entrance bus stop2Dufferin Safety2Crescent View2Congestion2Wider roads1Westhill-Dufferin intersection1Upset residents1Turning lights1Transit shelters1Trasfic circle1Townsite volume1Townsite1Street lighting1Strathmore1Stephenson Point1Restrict parking at curves1Restrict on-street parking1Remove cycling lanes1Pedestrian intersections1Pedestrian intersections1Parkway access1New residential developments1Manage on-street parking1Light rail train1Improve cycling network1Hospital turning lanes1Hospital taxi stand1Hospital taxi stand1Hospital drop-off parking1Hammond Bay1Enforce speed limits1Dufferin-Waddington intersection1Divert traffic1Departure Bay1Cycling safety1	·	
Hospital entrance bus stop Dufferin Safety Crescent View Congestion Wider roads Westhill-Dufferin intersection Upset residents Turning lights Transit shelters Traffic circle Townsite volume Townsite Street lighting Strathmore Stephenson Point Restrict parking at curves Restrict on-street parking Remove cycling lanes Pedestrian network Pedestrian intersections New residential developments Manage on-street parking Inmprove cycling network Hospital tarin Improve cycling nese Hospital tari stand Hospital signage Hospital drop-off parking Hammond Bay Enforce speed limits Dufferin-Waddington intersection Divert traffic Departure Bay Cycling safety 1		_
Dufferin Safety Crescent View Congestion Question Wider roads I Westhill-Dufferin intersection Upset residents I Turning lights I Transit shelters I Traffic circle I Townsite volume I Street lighting I Strathmore I Stephenson Point Restrict parking at curves Restrict on-street parking Remove cycling lanes Pedestrian intersections I Rew residential developments I Manage on-street parking I Improve cycling network Hospital turning lanes Hospital taxi stand Hospital drop-off parking Hammond Bay Enforce speed limits Dufferin-Waddington intersection Divert traffic Departure Bay Cycling safety I I Congestion I I I Improve cycling safety I I I I I I I I I I I I I I I I I I I	'	
Crescent View2Congestion2Wider roads1Westhill-Dufferin intersection1Upset residents1Turning lights1Transit shelters1Traffic circle1Townsite volume1Townsite volume1Street lighting1Strathmore1Stephenson Point1Restrict parking at curves1Restrict on-street parking1Remove cycling lanes1Pedestrian network1Pedestrian intersections1Parkway access1New residential developments1Manage on-street parking1Light rail train1Improve cycling network1Hospital turning lanes1Hospital taxi stand1Hospital drop-off parking1Hammond Bay1Enforce speed limits1Dufferin-Waddington intersection1Divert traffic1Departure Bay1Cycling safety1		
Congestion2Wider roads1Westhill-Dufferin intersection1Upset residents1Turning lights1Transit shelters1Traffic circle1Townsite volume1Townsite1Street lighting1Strathmore1Stephenson Point1Restrict parking at curves1Restrict on-street parking1Remove cycling lanes1Pedestrian network1Pedestrian intersections1Parkway access1New residential developments1Manage on-street parking1Light rail train1Improve cycling network1Hospital turning lanes1Hospital taxi stand1Hospital signage1Hospital drop-off parking1Hammond Bay1Enforce speed limits1Dufferin-Waddington intersection1Divert traffic1Departure Bay1Cycling safety1	•	
Wider roads Westhill-Dufferin intersection Upset residents Turning lights 1 Transit shelters 1 Traffic circle 1 Townsite volume 1 Street lighting Strathmore 1 Restrict parking at curves Restrict on-street parking Remove cycling lanes Pedestrian intersections Parkway access New residential developments Hospital train Improve cycling network Hospital taxi stand Hospital drop-off parking Hammond Bay Enforce speed limits Dufferin-Waddington intersection Divert traffic Departure Bay Cycling safety 1		
Westhill-Dufferin intersection1Upset residents1Turning lights1Transit shelters1Traffic circle1Townsite volume1Townsite1Street lighting1Strathmore1Stephenson Point1Restrict parking at curves1Restrict on-street parking1Remove cycling lanes1Pedestrian network1Pedestrian intersections1Parkway access1New residential developments1Manage on-street parking1Light rail train1Improve cycling network1Hospital turning lanes1Hospital taxi stand1Hospital drop-off parking1Hammond Bay1Enforce speed limits1Dufferin-Waddington intersection1Divert traffic1Departure Bay1Cycling safety1		
Upset residents 1 Turning lights 1 Transit shelters 1 Traffic circle 1 Townsite volume 1 Townsite volume 1 Street lighting 1 Strathmore 1 Stephenson Point 1 Restrict parking at curves 1 Restrict on-street parking 1 Remove cycling lanes 1 Pedestrian intersections 1 Parkway access 1 New residential developments 1 Manage on-street parking 1 Light rail train 1 Improve cycling network 1 Hospital turning lanes 1 Hospital taxi stand 1 Hospital drop-off parking 1 Hammond Bay 1 Enforce speed limits 1 Dufferin-Waddington intersection 1 Divert traffic 1 Departure Bay 1 Cycling safety 1		
Turning lights Transit shelters Traffic circle Townsite volume 1 Townsite Street lighting Strathmore Stephenson Point Restrict parking at curves Restrict on-street parking Remove cycling lanes Pedestrian network Pedestrian intersections Parkway access New residential developments Manage on-street parking Light rail train Improve cycling network Hospital turning lanes Hospital drop-off parking Hammond Bay Enforce speed limits Dufferin-Waddington intersection Divert traffic Departure Bay Cycling safety 1		
Transit shelters 1 Traffic circle 1 Townsite volume 1 Townsite volume 1 Street lighting 1 Strathmore 1 Stephenson Point 1 Restrict parking at curves 1 Restrict on-street parking 1 Remove cycling lanes 1 Pedestrian network 1 Pedestrian intersections 1 Parkway access 1 New residential developments 1 Manage on-street parking 1 Light rail train 1 Improve cycling network 1 Hospital turning lanes 1 Hospital signage 1 Hospital drop-off parking 1 Hammond Bay 1 Enforce speed limits 1 Dufferin-Waddington intersection 1 Divert traffic 1 Departure Bay 1 Cycling safety 1	<u>'</u>	_
Traffic circle Townsite volume 1 Townsite Street lighting Strathmore Stephenson Point Restrict parking at curves Restrict on-street parking Remove cycling lanes Pedestrian network Pedestrian intersections Parkway access New residential developments Manage on-street parking Light rail train Improve cycling network Hospital turning lanes Hospital signage Hospital drop-off parking Hammond Bay Enforce speed limits Dufferin-Waddington intersection 1 Townsite 1 Light rail train Light rail tr		_
Townsite volume Townsite Townsite Street lighting Strathmore Stephenson Point Restrict parking at curves Restrict on-street parking Remove cycling lanes Pedestrian network Pedestrian intersections Parkway access New residential developments Manage on-street parking Light rail train Improve cycling network Hospital turning lanes Hospital signage Hospital drop-off parking Hammond Bay Enforce speed limits Dufferin-Waddington intersection Divert traffic Departure Bay Cycling safety 1		_
Townsite 1 Street lighting 1 Strathmore 1 Stephenson Point 1 Restrict parking at curves 1 Restrict on-street parking 1 Remove cycling lanes 1 Pedestrian network 1 Pedestrian intersections 1 Parkway access 1 New residential developments 1 Manage on-street parking 1 Light rail train 1 Improve cycling network 1 Hospital turning lanes 1 Hospital signage 1 Hospital drop-off parking 1 Hammond Bay 1 Enforce speed limits 1 Dufferin-Waddington intersection 1 Divert traffic 1 Departure Bay 1 Cycling safety 1		_
Street lighting 1 Strathmore 1 Stephenson Point 1 Restrict parking at curves 1 Restrict on-street parking 1 Remove cycling lanes 1 Pedestrian network 1 Pedestrian intersections 1 Parkway access 1 New residential developments 1 Manage on-street parking 1 Light rail train 1 Improve cycling network 1 Hospital turning lanes 1 Hospital signage 1 Hospital drop-off parking 1 Enforce speed limits 1 Dufferin-Waddington intersection 1 Divert traffic 1 Departure Bay 1 Cycling safety 1	Townsite volume	1
Strathmore 1 Stephenson Point 1 Restrict parking at curves 1 Restrict on-street parking 1 Remove cycling lanes 1 Pedestrian network 1 Pedestrian intersections 1 Parkway access 1 New residential developments 1 Manage on-street parking 1 Light rail train 1 Improve cycling network 1 Hospital turning lanes 1 Hospital signage 1 Hospital drop-off parking 1 Hammond Bay 1 Enforce speed limits 1 Dufferin-Waddington intersection 1 Divert traffic 1 Departure Bay 1 Cycling safety 1	Townsite	1
Stephenson Point Restrict parking at curves 1 Restrict on-street parking Remove cycling lanes Pedestrian network 1 Pedestrian intersections Parkway access 1 New residential developments Manage on-street parking Light rail train Improve cycling network Hospital turning lanes Hospital signage Hospital drop-off parking Hammond Bay Enforce speed limits Dufferin-Waddington intersection Divert traffic Departure Bay Cycling safety 1 Restrict parking 1 1 Remove cycling lanes 1 1 1 1 1 1 1 1 1 1 1 1 1 1 1 1 1 1 1	Street lighting	1
Restrict parking at curves Restrict on-street parking Remove cycling lanes Pedestrian network Pedestrian intersections Parkway access New residential developments Manage on-street parking Light rail train Improve cycling network Hospital turning lanes Hospital taxi stand Hospital signage Hospital drop-off parking Hammond Bay Enforce speed limits Dufferin-Waddington intersection Divert traffic Departure Bay Cycling safety 1	Strathmore	1
Restrict on-street parking Remove cycling lanes Pedestrian network Pedestrian intersections Parkway access Intersections Parkway access Intersections Inters	Stephenson Point	1
Remove cycling lanes Pedestrian network Pedestrian intersections Parkway access I New residential developments I Manage on-street parking Light rail train Improve cycling network Hospital turning lanes Hospital taxi stand Hospital signage Hospital drop-off parking Hammond Bay Enforce speed limits Dufferin-Waddington intersection Divert traffic Departure Bay Cycling safety 1 1 1 1 1 1 1 1 1 1 1 1 1	Restrict parking at curves	1
Pedestrian network Pedestrian intersections Parkway access New residential developments Manage on-street parking Light rail train Improve cycling network Hospital turning lanes Hospital taxi stand Hospital signage Hospital drop-off parking Hammond Bay Enforce speed limits Dufferin-Waddington intersection Divert traffic Departure Bay Cycling safety 1 1 1 1 1 1 1 1 1 1 1 1 1	Restrict on-street parking	1
Pedestrian intersections1Parkway access1New residential developments1Manage on-street parking1Light rail train1Improve cycling network1Hospital turning lanes1Hospital taxi stand1Hospital signage1Hospital drop-off parking1Hammond Bay1Enforce speed limits1Dufferin-Waddington intersection1Divert traffic1Departure Bay1Cycling safety1	Remove cycling lanes	1
Parkway access1New residential developments1Manage on-street parking1Light rail train1Improve cycling network1Hospital turning lanes1Hospital taxi stand1Hospital signage1Hospital drop-off parking1Hammond Bay1Enforce speed limits1Dufferin-Waddington intersection1Divert traffic1Departure Bay1Cycling safety1	Pedestrian network	1
New residential developments1Manage on-street parking1Light rail train1Improve cycling network1Hospital turning lanes1Hospital taxi stand1Hospital signage1Hospital drop-off parking1Hammond Bay1Enforce speed limits1Dufferin-Waddington intersection1Divert traffic1Departure Bay1Cycling safety1	Pedestrian intersections	1
Manage on-street parking1Light rail train1Improve cycling network1Hospital turning lanes1Hospital taxi stand1Hospital signage1Hospital drop-off parking1Hammond Bay1Enforce speed limits1Dufferin-Waddington intersection1Divert traffic1Departure Bay1Cycling safety1	Parkway access	1
Light rail train 1 Improve cycling network 1 Hospital turning lanes 1 Hospital taxi stand 1 Hospital signage 1 Hospital drop-off parking 1 Hammond Bay 1 Enforce speed limits 1 Dufferin-Waddington intersection 1 Divert traffic 1 Departure Bay 1 Cycling safety 1	New residential developments	1
Improve cycling network1Hospital turning lanes1Hospital taxi stand1Hospital signage1Hospital drop-off parking1Hammond Bay1Enforce speed limits1Dufferin-Waddington intersection1Divert traffic1Departure Bay1Cycling safety1	Manage on-street parking	1
Hospital turning lanes Hospital taxi stand Hospital signage Hospital drop-off parking Hammond Bay Enforce speed limits Dufferin-Waddington intersection Divert traffic Departure Bay Cycling safety 1 1 1 1 1 1 1 1 1 1 1 1 1	Light rail train	1
Hospital taxi stand 1 Hospital signage 1 Hospital drop-off parking 1 Hammond Bay 1 Enforce speed limits 1 Dufferin-Waddington intersection 1 Divert traffic 1 Departure Bay 1 Cycling safety 1	Improve cycling network	1
Hospital signage 1 Hospital drop-off parking 1 Hammond Bay 1 Enforce speed limits 1 Dufferin-Waddington intersection 1 Divert traffic 1 Departure Bay 1 Cycling safety 1	Hospital turning lanes	1
Hospital drop-off parking 1 Hammond Bay 1 Enforce speed limits 1 Dufferin-Waddington intersection 1 Divert traffic 1 Departure Bay 1 Cycling safety 1	Hospital taxi stand	1
Hammond Bay 1 Enforce speed limits 1 Dufferin-Waddington intersection 1 Divert traffic 1 Departure Bay 1 Cycling safety 1	Hospital signage	1
Hammond Bay 1 Enforce speed limits 1 Dufferin-Waddington intersection 1 Divert traffic 1 Departure Bay 1 Cycling safety 1	Hospital drop-off parking	1
Enforce speed limits 1 Dufferin-Waddington intersection 1 Divert traffic 1 Departure Bay 1 Cycling safety 1		1
Dufferin-Waddington intersection1Divert traffic1Departure Bay1Cycling safety1	•	1
Divert traffic1Departure Bay1Cycling safety1	•	
Cycling safety 1		1
Cycling safety 1	Departure Bay	1
	-	1
	Car pools	1

Q 14. Do you park a vehicle on the street in the hospital area?

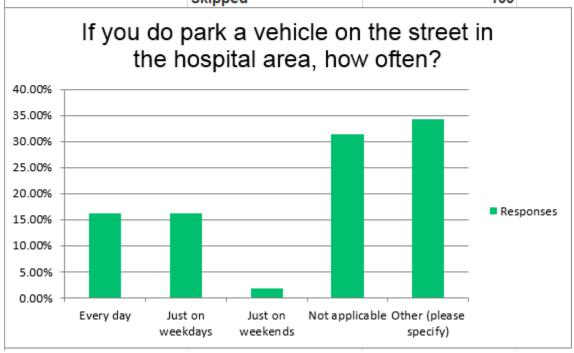
Hospital Area F	Plan - Issues an	d Opportunities	
Do you park a ve	hicle on the stree	et in the hospital area?	
Answer Choices	Re	esponses	
Yes	51.41%	200	
No	48.59%	189	
	Answered	389	
	Skipped	115	

Do you park a vehicle on the street in the hospital area?



Q 15. If you do park a vehicle on the street in the hospital area, how often?

Answer Choices	Respor	Responses	
Every day	16.27%	55	
Just on weekdays	16.27%	55	
Just on weekends	1.78%	6	
Not applicable	31.36%	106	
Other (please specify)	34.32%	116	
	Answered	338	
	Skipped	166	



RESULTS		
TOPIC	Number of mentions	
Anytime - frequently	97	
Anytime - Infrequently	57	
Never	12	
Every Day	3	
Weekdays	3	

Q 16. If you park on the street in the hospital area, what time of day?

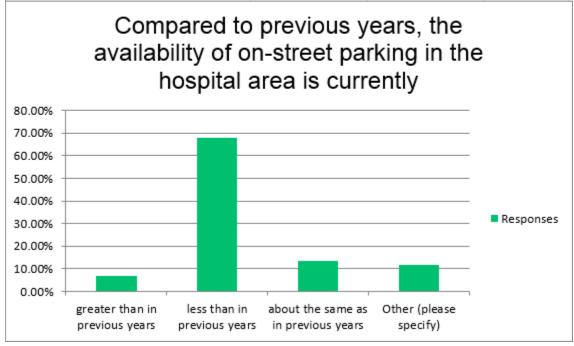
Answer Choices	F	Responses	
Morning	32.62%	106	
Afternoon	20.92%	68	
Evening	15.38%	50	
All day	34.46%	112	
Over night	13.54%	44	
Not applicable	32.00%	104	
Other (please specify)	7.69%	25	
	Answered	325	
	Skipped	179	



RESULTS		
TOPIC	Number of	
	mentions	
Shift work: (day or	12	
night)		
Not applicable	6	
Morning	3	
Afternoon	3	
All day	3	
Evening	1	
Overnight	1	

Q 17. Compared to previous years, the availability of on-street parking in the hospital area is currently:

Answer Choices	Responses		
greater than in previous years	6.82%	24	
less than in previous years	67.90%	239	
about the same as in previous years	13.64%	48	
Other (please specify)	11.65%	41	
	Answered	352	
	Skipped	152	



RESULTS		
TOPIC	Number of mentions	
Unknown	15	
Less than in previous	14	
years		
Not applicable (don't	6	
park on streets)		
About the same as in	3	
previous years		
Greater than in	2	
previous years		

Q 18. Do you have any specific concerns about on-street parking in the hospital area?

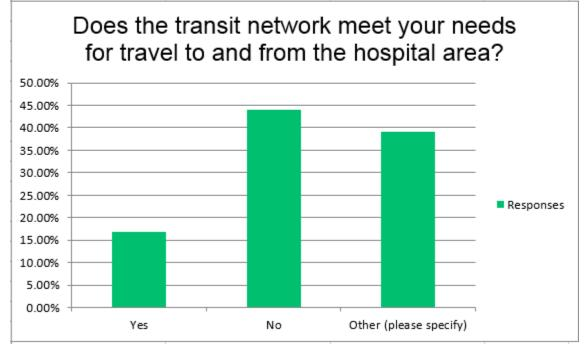
Answered 300 Skipped 204

RESULTS		
TOPIC	Number of mentions	
Insufficient on-street parking	70	
Reduced visibility	33	
Insufficient hospital parking	29	
Respectful of residents' concerns	26	
Vandalism	25	
Pedestrian safety	22	
Bylaw enforcement	20	
Driveways	18	
Free parking	17	
Street lighting	17	
Break-ins	16	
Intersections	12	
Parking infrastructure	12	
Residents-only parking	11	
Safety and Security	10	
Upset residents	9	
Congestion	8	
Fearful of city controls	8	
Fender-benders	8	
Narrow road	8	
Frustrating	6	
Boundary cycling dangerous	5	
Crescent View	5	
Dufferin	5	
Snow removal	5	
Cycling safety	4	
Grant Avenue	4	
New residential developments	4	
Crime	3	
Forest Drive	3	

Parking controls frustrating	3
Pedestrian infrastructure	3
Theft	3
Too expensive	3
Collisions	2
Dangerous Roads	2
Insufficient clinic parking	2
Parking meters	2
Replacing parking with cycling lanes	2
Transit	2
Angled parking	1
Bicycle parking	1
Bowen	1
Car pool	1
Controls required	1
Corners	1
Cycling infrastructure	1
Going to get worse	1
Hit-and-runs	1
Honeysuckle	1
Local businesses	1
Nelson Street	1
No NRGH employee street parking	1
Off-peak hours residents-only parking	1
Personal security	1
Reduce speed	1
Residents' barricades	1
Residents' exempt from price controls	1
Shared off-street parking	1
Signage	1
Signs	1
Time restrictions frustrating	1
Traffic enforcement	1
Waste of public space	1

Q 19. Does the transit network meet your needs for travel to and from the hospital area?

Answer Choices	Respo	nses	
Yes	16.91%	58	
No	44.02%	151	
Other (please specify)	39.07%	134	
	Answered	343	
	Skipped	161	



RESULTS		
TOPIC	Number of mentions	
Don't use transit	59	
Not applicable	40	
No - Infrequent	9	
schedule		
No - too slow	8	
No bus service	8	
from outside		
Nanaimo		
No - earlier and	8	
later schedule for		
shift workers		
needed		
Yes	4	
No - Stop too far	2	
away		

Q 20. What could be done to improve the transit network in the serving the hospital area?

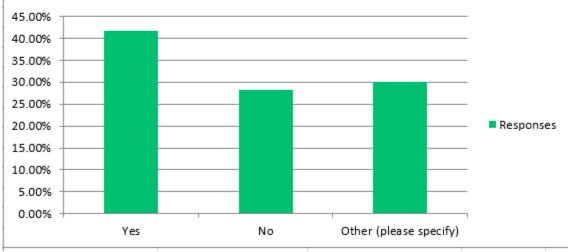
Answered 214 Skipped 290

RESULTS		
TOPIC	Number of mentions	
Increase the frequency	58	
Increase the service hours	34	
Match transit schedule to		
hospital staff schedules	30	
Improve routes	21	
Create a hospital express	20	
Improve the service	10	
Expand network	8	
Park-and-Ride	7	
Hospital stop	6	
Good as it is	4	
Improve the road network	4	
Train	5	
Transit incentives	4	
Improve cycling		
infrastructure	3	
Smaller buses	3	
Bus stops	2	
Reliability	2	
Bicycle parking	1	
Make transit free	1	
Hospital shifts	1	
On time	1	
Service	1	

Q 21. Does the pedestrian and cycling network meet your needs for active transportation in the hospital area?

Answer Choices	Resp	onses	
Yes	41.67%	140	
No	28.27%	95	
Other (please specify)	30.06%	101	
	Answered	336	
	Skipped	168	

Does the pedestrian and cycling network meet your needs for active transportation in the hospital area?



RESULTS		
TOPIC	Number of mentions	
Not applicable	25	
No: Need more sidewalks	15	
No: Bike lanes are confusing	13	
and dangerous		
No: Dangerous drivers	9	
No: Need more crosswalks	9	
with lights		
No: Need more bike lanes	6	
and amenities		
No: Cycling Unsafe	3	
Yes	2	
No: Dangerous intersections	2	
Yes: Good bike lanes	2	
OK but still needs	3	
improvement		
No: Gravel on roads is	1	
dangerous		
No: Parking congestion	1	
creates unsafe conditions		

O 22. What sould be done to improve the use and sefety of the medicatries and

Q 22. What could be done to improve the use and safety of the pedestrian and cycling network in the hospital area?

Answered 232 Skipped 272

RESULTS		
TOPIC	Number of mentions	
Cycling lanes	62	
Crosswalks	35	
Sidewalks	31	
Dufferin	23	
Intersection safety	20	
Boundary cycling dangerous	13	
Street lighting	11	
Bylaw enforcement	10	
Good	8	
Traffic enforcement	8	
Bike parking	5	
Bike storage	5	
Reduce speeds	5	
Education	4	
Limit cycling	3	
Meredith	3	
Personal safety	3	
Traffic calming	3	
Traffic signs	3	
Widen roads	5	
Crescent View	2	
Grant	2	
Island Highway	8	
Nelson	2	
Northfield	2	
Park trails	4	
Pedestrian signs	2	
Waddington	2	
Beaufort Park	1	
Bowen	1	

Clean underpasses	1
Control traffic	1
Cycling infrastructure	1
Free hospital parking	1
Hammond Bay	1
Hospital parkade	1
Hospital paths	1
Hospital skywalk	1
Improve transit	2
Maintenance	1
New pedestrian underpass	1
Police	1
Residents' parking	1
Seafield	1
Slower speeds	1
Townsite	1

Q 23. Are there any issues or opportunities in the hospital area that you would like to identify?

Answered 215 Skipped 290

RESULTS		
Topic	Number of mentions	
More parking	116	
Safety	16	
Hospital growth/ improvements	14	
Use empty space in area	13	
Busy traffic	11	
Social problems (substance abuse/mental health)	10	
Intersection (Northfield/Boundary), others	9	
Sidewalks	8	
No smoking/		
Designated smoking areas	8	
Crosswalks	7	
Reduce crime	6	
Speeding control	6	
Healthcare services	6	
Police/security presence	5	
More greenspace	5	
Establish a good plan	4	
Roads	4	
Walkability	4	
Community police station	3	
Retain community feel to neighbourhood	3	
Signage	3	
Restaurants	3	
Food trucks	2	
Wheelchair accessibility	2	
Improve relationship between residents and		
hospital	2	
More trees/protect trees	2	
Improve visibility	2	
Bike friendly	2	
Parks/trails maintenance	2	

Keep schools from closing	1
Rats	1
Limit density	1
Remove bike lanes	1
Condo development	1
Snow removal	1
Wellness services	1
Monitor scooter users	1
Public washrooms	1
Emergency services (fire/earthquake)	1